











Main Campus Map




Floor 1 Destinations

-  Perelman Emergency Center
-  Skirball Elevators was **D**
-  Information
-  Parking
-  Valet
-  Restrooms


Blue Pathway

-  Tisch North Elevators was **A**
-  Tisch South Elevators new elevators
-  Meditation Room
-  Patient Admitting

Yellow Pathway

-  Medical Science Elevators was **B**
-  Smilow Elevators was **S**
- Berman Lecture Hall
- Coles Student Center
- Farkas Auditorium
- Gallery
- Murphy Conference Room
-  Smilow Cafe
- Smilow Meeting Rooms – Goldstein Conference Center

Green Pathway

-  Schwartz East Elevators was **H**
-  Schwartz West Elevators was **G**
-  Silverstein Elevators was **F**
-  Argo Tea
- Outpatient Lab
-  Pharmacy



M34
M34a

34th Street ↔

←
To **6** Train
33rd St & Park Ave

33rd Street ←

Emergency Entrance 

First Avenue ↑

Main Lobby Entrance 

Schwartz Entrance 

30th Street →